

Interaction with Japanese Enterprises



Khyber Pakhtunkhwa The Land of **Growing Opportunities**

by

KP-BOIT

Japanese Companies in Pakistan

























































































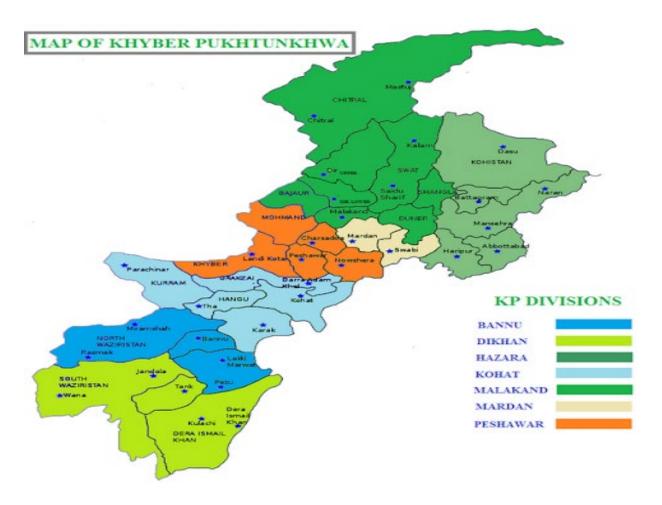






Khyber Pakhtunkhwa

- Khyber Pakhtunkhwa is spread over an Area of 97,632 SqKm having population of 35.5 million
- The Province has thirty four (34)
 Districts and Seven (07) Divisions





Khyber Pakhtunkhwa

- KP is a gateway to Central Asia linked with People Republic of China
- GDP contribution is Rs. 1.3 Trillion registering 10.10% of total GDP
- Per Capita Income of KP is Rs. 1,19,000 per annum
- ❖ Population of KP is 35.5 Million





About KP-BOIT?

- ❖ Government of Khyber Pakhtunkhwa (GoKP) has established Khyber Pakhtunkhwa Board of Investment and Trade (KP-BOIT) to help in creating an enabling environment and to achieve economic prosperity and growth by attracting local as well as foreign investment in the Province
- ❖ KP-BOIT aims to flourish and revive the investment climate of Khyber Pakhtunkhwa and turn it into a lucrative investment friendly destination, by providing one-window operation by proactively engaging with all the stakeholders
- Act as a bridge between investors and all the Government Departments and organizations in order to facilitate timely decision making



KP-BOIT - Focal Point for Ease of Doing Business (EoDB)





Key Investment Sectors in Khyber Pakhtunkhwa

- Mine & Mineral
- Tourism
- Hydel & Renewable energy
- Services Sector including IT
- Agriculture & livestock
- Medical & Health care
- Labour Intensive Industry
- Infrastructure & Housing
- Education and vocational training






Resource Base

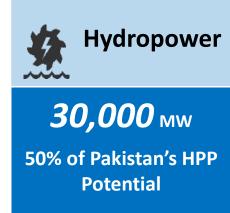
Key Economic Sectors

'Energy & Minerals Super Market'











>70 mn Carets

Emerald, Ruby, Beryl,
Garnet, Aquamarine,
Topaz Peridot,
Serpentine, Hematite

etc.



Silica etc.



Resource Base

Other Economic Sectors



250 '000 tons / year

Apricot, Peach, Pear, Plum, Apple, Citrus



>100,000

Local, University Enrollment

20

Local, state-run universities

+ Islamabad



Milk 17.5 bn litres

Cattle 28 mn heads

Buffalo, Sheep, Goat also, Donkey, Horse



Forestry

1.5 mn ha

Forest Cover: Blue Pine, Kail, Pine, Spruce 'billion tree tsunami'



Major Launch Point for Tourist Destinations

Adventure, Leisure, Nature, History


(incl. Buddhist, Colonial and Islamic)

Peshawar, Northern Areas, Chitral, Swat, Dir, Kaghan, etc.



Investment Opportunities in Key Sectors







Agriculture & Livestock





SEZs / Industrial Estates / EPZ









Hydel Power





Oil & Gas





<u>Infrastructure</u>





Thank You







invest@kpboit.gov.pk

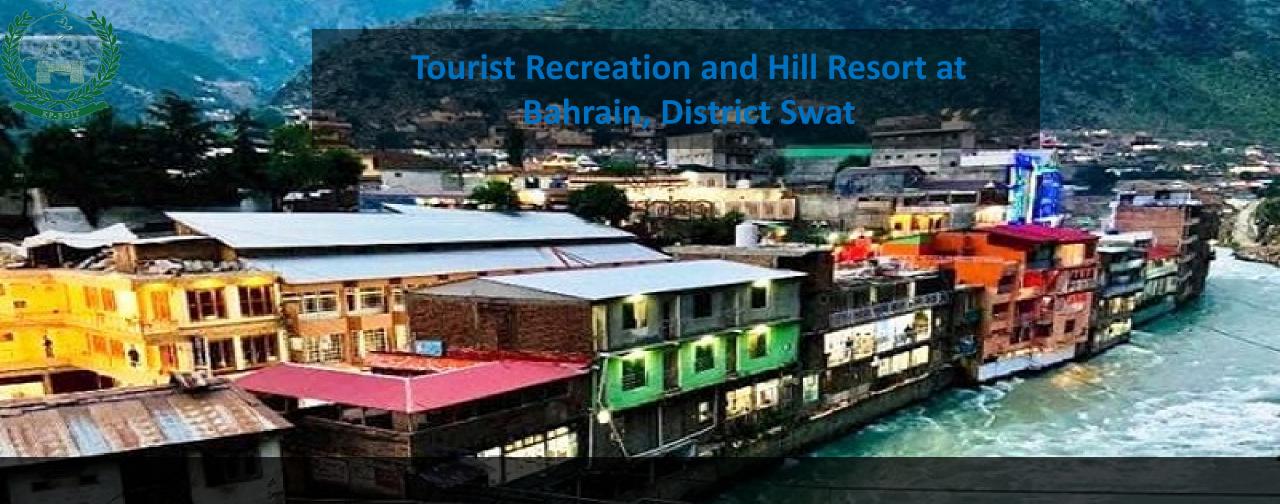


https://www.facebook.com/KPBOIT/



https://www.twittwe.com/InvestinKP/





Bahrain is a popular hill station located in Swat District of Khyber Pakhtunkhwa, 60 km North of Mingora on the bank of Swat river

- Proposed Sports & Recreational Facilities:
 - ☐ Hotel, Restaurant, Huts & Chalets, River Side Camping, Art & Craft Shops, Hill Climbing & Tracking, Mosque, Fishing, Rafting, Public Wash Rooms, Parking Areas, Basic Health Unit, Backup Power Generation Facilities



Tourist Recreation, Sports Facilities, Theme Park at Hund, District Swabi (Indus River on M1 Motorway)



Project Details:

Area proposed is approximately 400 Kanals at Hund adjacent to M1 Motorway, following recreational facilities, sports, entertainments will be part of the scheme, Restaurants, Day Rooms, Lake, Boating and water sports, Fishing points, Indoor sports facilities, Parks, Horse Riding, Swimming Pool, Tennis / Badminton Courts, Shopping Center, Play Area, fun rides, Mosque, Parking Area, Public Wash Rooms, Other recreational facilities, Emergency Medical Aid, Backup power generation facility



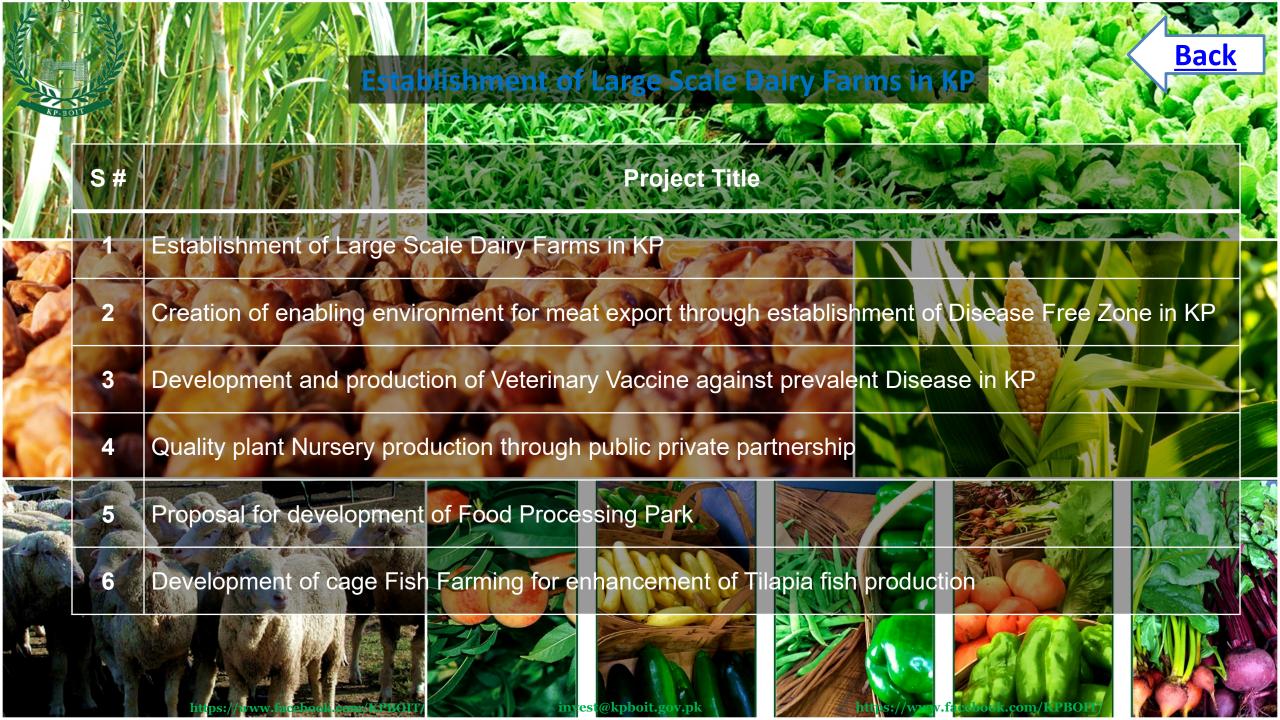
There is potential for setting up a modern International Standard tourism resort at the base of Takhtbhai Archeological Ruins (Buddhist remains). It is famous destination for tourists and establishment of the resort will further add value to the location

Project Details:

The land approximately 54 Kanals will be made available to the investor on long lease. The following facilities will be part of the scheme, Hotel, Restaurant (Chalet type to blend in to the heritage), Visual Tour Theater, Art Gallery, Art and Craft Shops, Meditation Center (for Buddhist), Hill Climbing, Health Club, Recreation Park, Parking Area, Emergency Medical facilities, Back up Power Generation facility, Restaurant, Tuck Shops and Rest Places for day tourist.

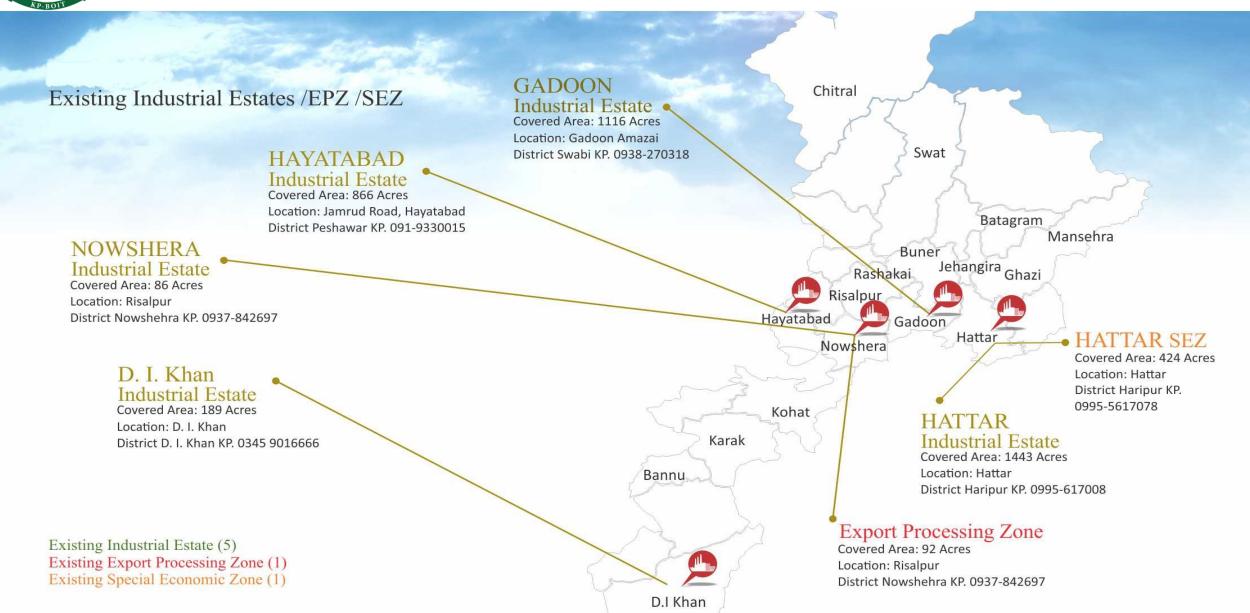








SEZs / Industrial Estates / EPZ





Special Economic Zones (SEZs)

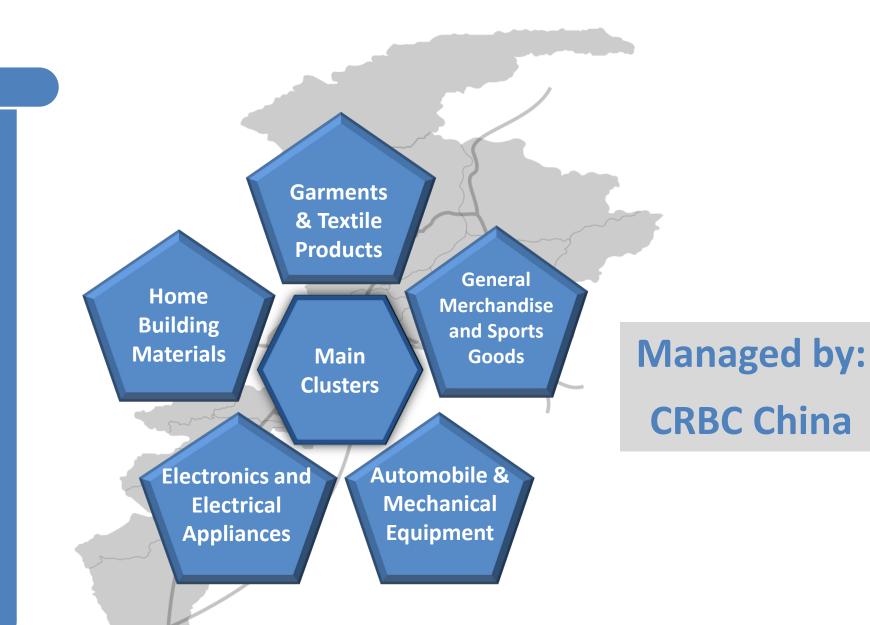


' ... Park like Environment ...'

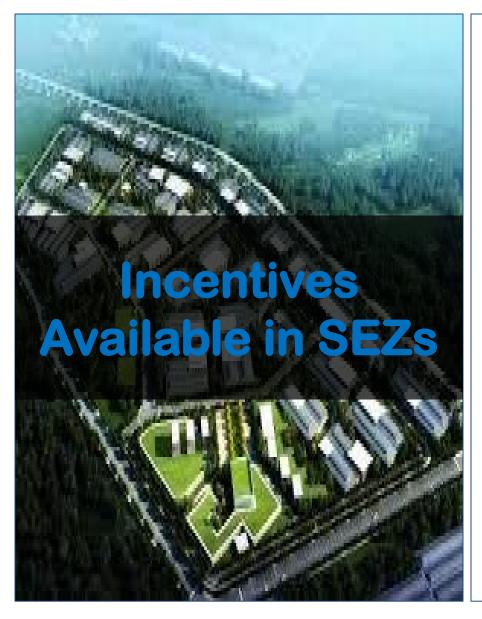


Rashakai SEZ 1000 acres

Main Industrial Clustering







Developers

- ☐ One-time custom duty exemption on import <u>Capital</u> <u>Goods</u>
- ☐ Income Tax exemption for 10 years from the date of signing of Development Agreement

Co-Developers

☐ Concession and exemptions available to the developers of SEZs may be extended to co-developers, subject to relinquishment of the same by the developer and endorsement by respective SEZA

Zone Enterprise

- ☐ One-time custom duty exemption on import of **Capital Goods**
- ☐ Income tax exemption for 10 years from the date the developer certifies that the zone enterprise has commenced commercial operation





Emerald Mines & Placer Gold



Emerald Mines

Block A

Area (acres) 28


Est Res (Cat mn):

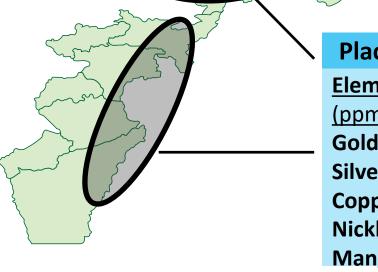
Block B

Area (acres) 48

Est Res (Cat mn): 10

Placer Gold at Nowshera, Swabi, Charsadda, Tank, Karak





Placer Gold Blocks

Elements Found

(ppm)

Gold 2.5

Silver 6.5

Copper 80

Nickle 200

Manganese 400





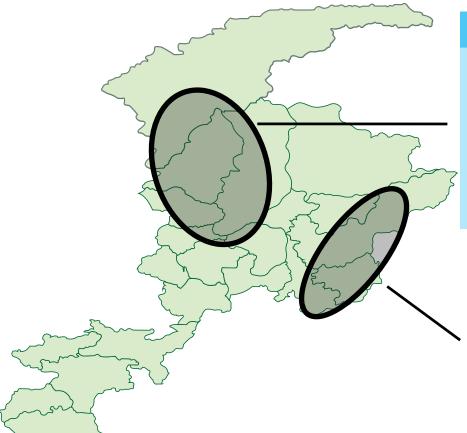
9 Metallic Blocks in Malakand & Hazara











Malakand Div (Area Km2)

SorRich C	Copper-Molybdum	175
Tirich gol	Fine Gold	183
Morich	Nickle-Zinc 1	88
Pakhturi	Copper-Zinc	175
Laaspur	Nickle -Gold	126

Hazara Div (Area Km2)

Jalkot	76.8
Jalkot 2	173.4
Kandia Valley	195.7
Pazang	52.6



Projects / Sectors with Investment Potential (Mines & Minerals)

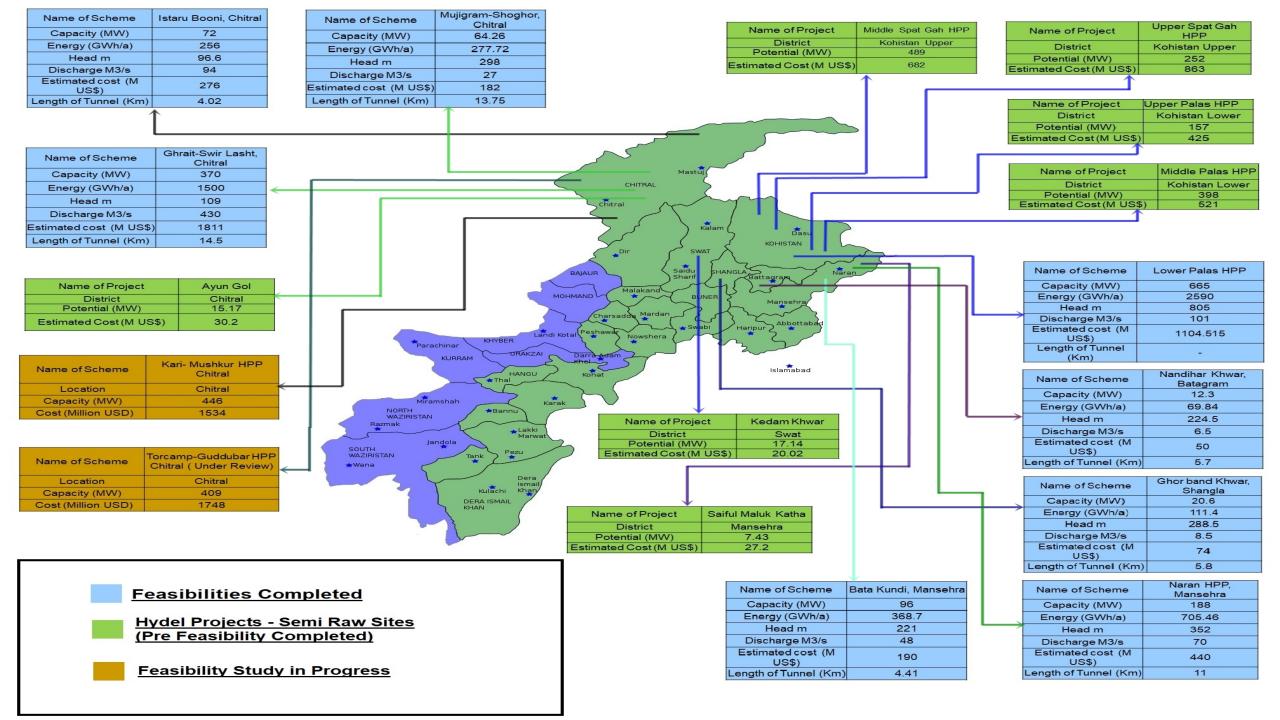


Establishment of Cement Plant at D.I.Khan (Darzinda)

Salient Features:

- Darzinda 80 km west of D.I khan, A strategic conjunction of KP, Punjab, Baluchistan. Bright Prospects in the light of CPEC
- Area of Cement plant 1000 Acres
- Life of Raw material: 75 years
- Pay back period: 5.3 years @ 19% rate
- Plant capacity: 7000 MTPD







Projects / Sectors with Investment Potential (Energy & Power Sector)

Completed Feasibilities

Sr. No		Capacity	Discharge	Estimated cost
	Name of Scheme	(MW)	M³/s	(M US\$)
1	Lower Palas HPP	665	101	1104.515
2	Madian HPP	157	-	429.77
3	Naran HPP, Mansehra	188	70	440
4	Bata Kundi, Mansehra	96	48	190
5	Ghor band Khwar, Shangla	20.6	8.5	74
6	Nandihar Khwar, Batagram	12.3	6.5	50
7	Ghrait-Swir Lasht, Chitral	370	430	1811
8	Istaru Booni, Chitral	72	94	276
9	Mujigram-Shoghor, Chitral	64.26	27	182
	Total	1645		4557





Projects / Sectors with Investment Potential (Energy & Power Sector)

Investment Opportunities in the Transmission Network

S.No.	Name of Project / Location	Capacity	Project Cost (USD'M)
1.	225KM – EHV Transmission Line, Chitral, KP	500KV	112.5
2.	Drosh Grid Station, EHV Chitral	500KV	40
3.	Chakdara Grid Station, EHV	500KV	40
	Total		192.5









Establishment of an Oil Refinery

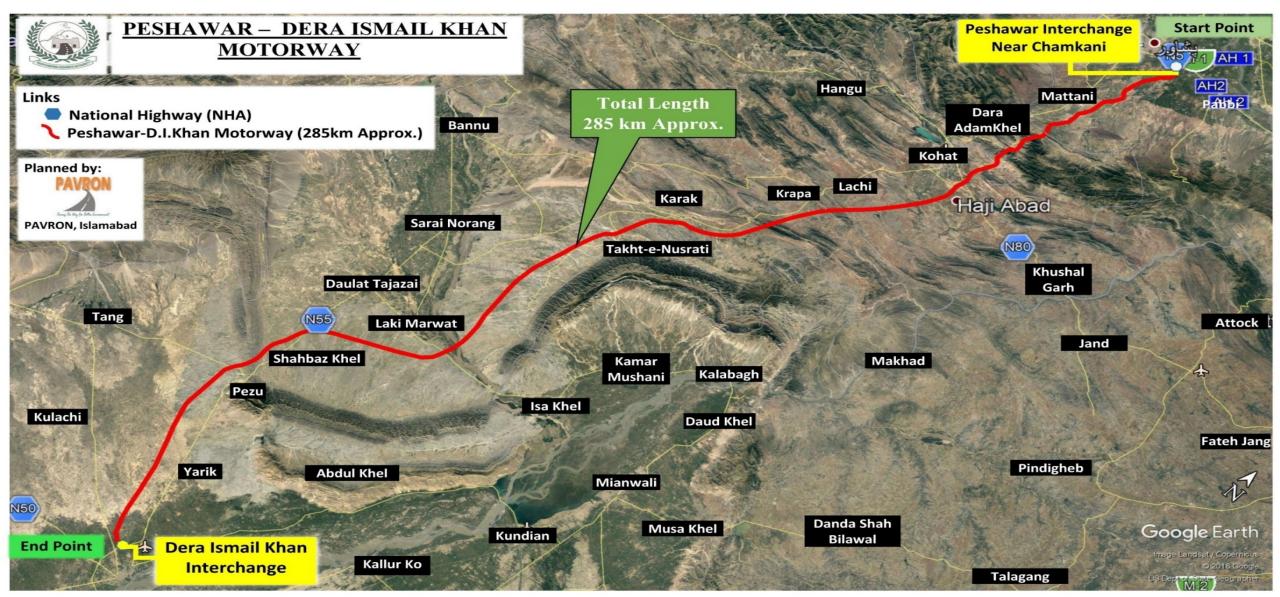
• Engage Investors and conduct meetings to bring national / foreign investors for the following Oil Blocks

S.No	Blocks	Area (km2)
1	Lakki	1084
2	DIK East	446
3	DIK West	300
4	Nowshera	2136
5	Miran	1064
6	Charsadda	2436
7	Khushal	417





Construction of Peshawar – D.I Khan Motorway (340 KM) (under CPEC Project)





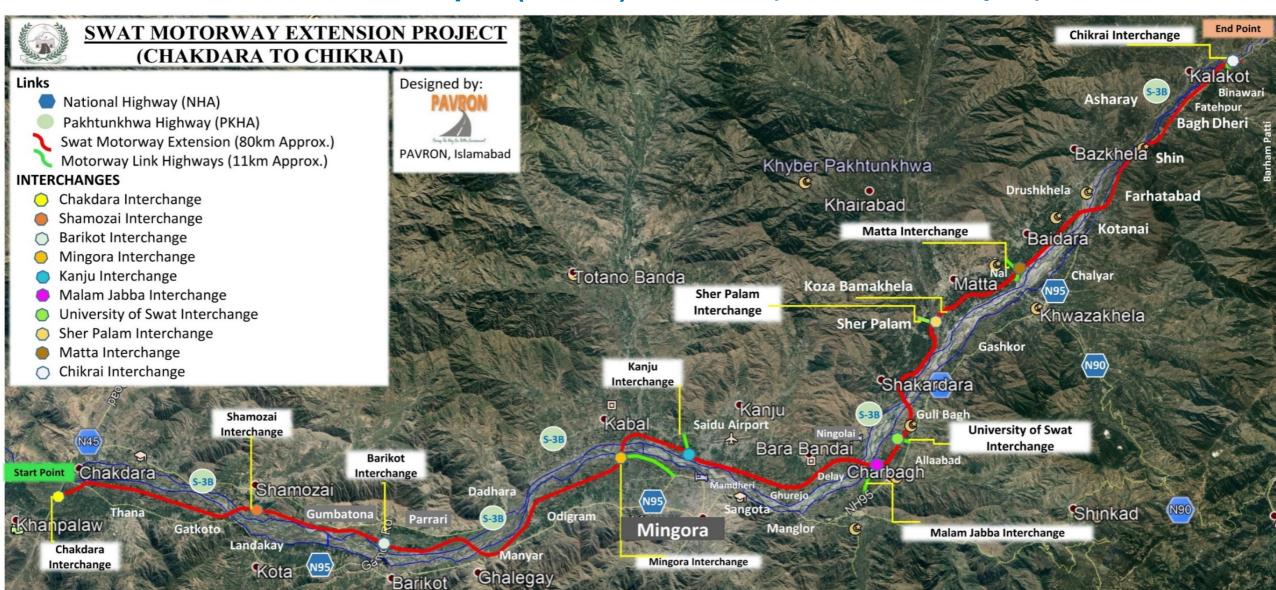
Construction of Peshawar – D.I Khan Motorway (340 KM) (under CPEC Project)

PROJECT SCOPE

Alignment	New
Project Length	340 Kilometers (fenced)
Right of Way	80-100 Meter
No. of Lanes	6 Lanes
Design Speed	120Km/hr
Central Median	New Jersey Barrier (NJB)
Shoulder width (Treated)	Outer – 3 meter & Inner – 1 meter
Interchanges	15 Nos.
Tunnels	3 Tunnels (Dara Adam Khel)
Average Annual Daily Traffic	15,000 – 18,000
Cost of Land & Re-Settlement	Rs. 15 Billion (Approx.)
Cost of 3 Tunnel (4 KM 2 Lane)	Rs. 15 Billion (Approx.)
Construction Cost (Approx.)	Rs. 195 Billion (Approx.)



Construction of Swat Expressway From Chakdara to Fatehpur (80 KM) Phase-II (under CPEC Project)









PROJECT SCOPE

Alignment	New
Project Length	80 Kilometers (fenced)
Right of Way	50-55 Meter (approx. 165ft)
No. of Lanes	4 Lanes extendable to 6 Lanes
Design Speed	120Km/hr
Future Planning	Addition of 2 outer lanes
Central Median	New Jersey Barrier (NJB)
Shoulder width (Treated)	Outer – 3 meter & Inner – 1 meter
Interchanges	09 Nos.
Main Bridges of River Swat	08 Nos
Link Highways (S-3B & N95)	Provided (Where needed)
Average Annual Daily Traffic	16,000 – 22,000
Cost of Land & Re-Settlement	Rs 20.5 Billion (Approx.)
Construction Cost (Approx.)	Rs 49.6 Billion (Approx)